

# Planning Justification Report

2166 North Monaghan Parkway, PL 4 CON 11 Monaghan

Township of Cavan Monaghan, County of Peterborough Prepared For Robb Bennett November 1, 2024 This Planning Justification Report has been prepared in support of an Application for Official Plan Amendment and Zoning By-law Amendment affecting the subject lands, known legally as: 2166 North Monaghan Parkway, Geographic Township of Monaghan, Township of Cavan Monaghan, County of Peterborough

EcoVue Project No: [22-2404]



416 Chambers Street
Peterborough, Ontario
K9H 3V1
PHONE // 705.876.8340
TOLL FREE // 877.652.1466
FAX // 705.742.8343
EMAIL // info@ecovueconsulting.com
WEB // www.ecovueconsulting.com

## **Table of Contents**

1.0	BACK	GROUND	1
1.1		Description of Subject Property and Surrounding Lands	2
1.2		Description of the Proposed Official Plan and Zoning By-law Amendments	4
1.3		Pre-Consultation with the County of Peterborough and Township of Cavan Monag	ghan
– A	ugust 14,	2024	5
2.0	POLIC	Y REVIEW	8
2.1		Provincial Planning Statement (2024)	9
	2.1.1	Building Homes, Sustaining Strong and Competitive Communities	9
	2.1.2	Rural Areas in Municipalities	10
	2.1.3	Rural Lands in Municipalities	11
	2.1.4	Sewage, Water and Stormwater Policies	12
	2.1.5	Natural Heritage	12
	2.1.6	Natural Hazards and Human Made Hazards	14
2.2		Local Planning Documents	15
	2.2.1	County of Peterborough Official Plan	15
	2.2.2	Township of Cavan Monaghan Official Plan	16
	2.2.3	Township of Cavan Monaghan Comprehensive Zoning By-law No. 2018-58	19
3.0	SUMM	ARY	22
4.0	APPEN	IDICES	24
4.1 Cav	an Mona	Appendix A: Pre-Consultation Summary: County of Peterborough and Townshi	•
4.2		Appendix B: Minimum Distance Separation I Calculations: EcoVue Consulting Serv	ices
Inc.			26

4.3	Appendix	C:	Correspondence	with	Otonabee	Region	Conservation	Authority	and
Township of	Cavan Mon	agh	nan						27

# **Figures**

FIGURE 1 – SITE LOCATION	3
FIGURE 2 – CONCEPT PLAN	7
FIGURE 3 – TOWNSHIP OF CAVAN MONAGHAN OFFICIAL PLAN SCHEDULE 'A	.' 17
FIGURE 4 – TOWNSHIP OF CAVAN MONAGHAN COMPREHENSIVE ZONING	BY-LAW NO.
2018–58	21

## **Tables**

NO TABLE OF FIGURES ENTRIES FOUND.



# Background

The following Planning Justification Report (PJR) is being submitted in support of Applications for Official Plan Amendment and Zoning By-law Amendment under the *Planning Act*, affecting lands located at 2166 North Monaghan Parkway, Geographic Township of Monaghan, Township of Cavan Monaghan, County of Peterborough (Figure 1 – Site Location).

An application for Official Plan Amendment is required to redesignate the subject lands to a Special Policy Area in order to permit the construction of a second detached residential dwelling on the subject lands.

The lands are currently designated <u>Rural Areas</u> in the Township of Cavan Monaghan Official Plan. According to the policies contained in the Township of Cavan Monaghan Official Plan, the property is not permitted to contain two (2) fully serviced detached residential dwellings; as such, a site-specific Official Plan amendment is required to permit the future residential dwelling.

This report will provide details of the site characteristics, a summary of the amendment and future residential development of the subject lands, and an explanation of how each application is consistent with and conforms to the applicable Provincial and local land use planning documents.

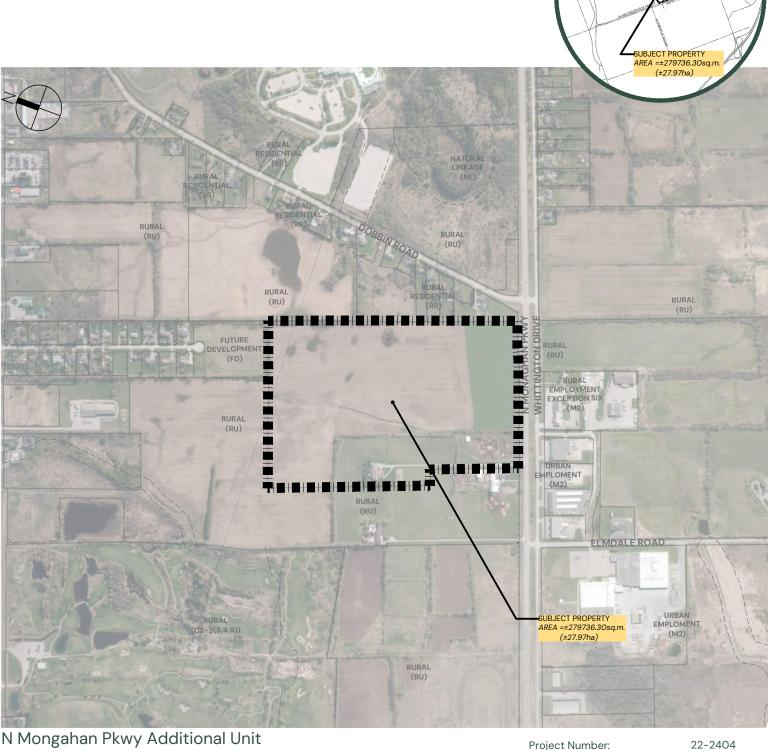
#### 1.1 Description of Subject Property and Surrounding Lands

The subject property is located at 2166 North Monaghan Parkway in the Monaghan Ward of the Township of Cavan Monaghan in the County of Peterborough. The property is located on the north side of North Monaghan Parkway and is approximately 27.81 hectares (68.72 acres) with ~385 metres (1,263 feet) of municipal frontage on North Monaghan Parkway.

The property currently contains one (1) existing detached residential dwelling connected to private individual well and septic system, as well as one (1) accessory detached garage. The residential dwelling is set back approximately 370 metres from North Monaghan Parkway; the lands immediately surrounding the residential dwelling (within 100 metres; approximately 4 hectares total) are grassed and/or landscaped with minor vegetation. The balance of the lands (approximately 20 hectares) is used for agricultural purposes.



### Figure 1 - Site Location



#### N Mongahan Pkwy Additional Unit **Robb Bennett**

2166 North Monaghan Parkway Part of Lot 04 Concession 11 Geog. Twp. of Monaghan Township of Cavan Monaghan County of Peterborough

Project Number:

Horiz. Scale:

1:1,000

Date:

October 28, 2024



416 Chambers Street Peterborough, ON K9H 3V1 T 705.876.8340 | F 705.742.8343 www.ecovueconsulting.com

The subject property is designated <u>Rural Areas</u> in the Township of Cavan Monaghan Official Plan and currently zoned Rural (RU) according to Map B-5 of the Township of Cavan Monaghan Comprehensive Zoning By-law No. 2018-58.

The surrounding land uses are primarily rural, low density residential, and agricultural. Lands within the immediate vicinity of the proposed development are zoned Rural (RU), Rural Residential (RR), Future Development (FD), and Rural Employment (M2). The property is bound by:

- · Residential uses to the north and east;
- Rural employment uses to the south; and
- Rural and agricultural uses to the west.

# 1.2 Description of the Proposed Official Plan and Zoning By-law Amendments

The property owner, Mr. Robb Bennett, is proposing to construct a second detached residential dwelling unit on individual private services on the subject property. However, due to policies contained in the Township of Cavan Monaghan Official Plan (CMOP), the subject lands are not permitted to contain more than one (1) detached residential dwelling.

More specifically, Section 5.2.2 states that within the Rural Areas:

"Limited residential uses, recreational uses and small-scale commercial or industrial uses such as the following are also permitted:

a) Single dwelling houses on existing lots of record or lots created by a consent to a land severance are permitted provided they are compatible with adjacent land uses; [...]"

It should be noted that the Township of Cavan Monaghan Official Plan permits "secondary suites" in two forms:

 Accessory Apartments, which are intended to be contained within the existing residential dwelling; and



• Garden Suites, which are applied for under Section 39.2 of the *Planning Act* and are intended to be detached, temporary, and portable.

As the property owner is proposing to construct a second permanent, detached, residential dwelling on the subject lands where an existing residential dwelling exists, an amendment to the Official Plan is being requested.

Additionally, the Rural (RU) Zone does not permit the construction of a second residential dwelling on the subject lands. As such, an amendment to the Township's Zoning By-law is also required to permit the second residential dwelling.

The proposed location of the second detached residential dwelling is shown in **Figure 2 – Concept Plan.** 

# 1.3 Pre-Consultation with the County of Peterborough and Township of Cavan Monaghan – August 14, 2024

An in-person Pre-Consultation meeting was attended by the property owner and Township of Cavan Monaghan staff on August 14, 2024. A copy of the Pre-Consultation Summary has been provided in **Appendix A** to this Report.

Township of Cavan Monaghan staff provided their review of the proposal and outlined the supporting materials required to be submitted in support of the application for Official Plan and Zoning By-law Amendment. Specifically, the Township requested that a Minimum Distance Separation I (MDS I) Calculation (Appendix B) be completed and submitted with the required applications:

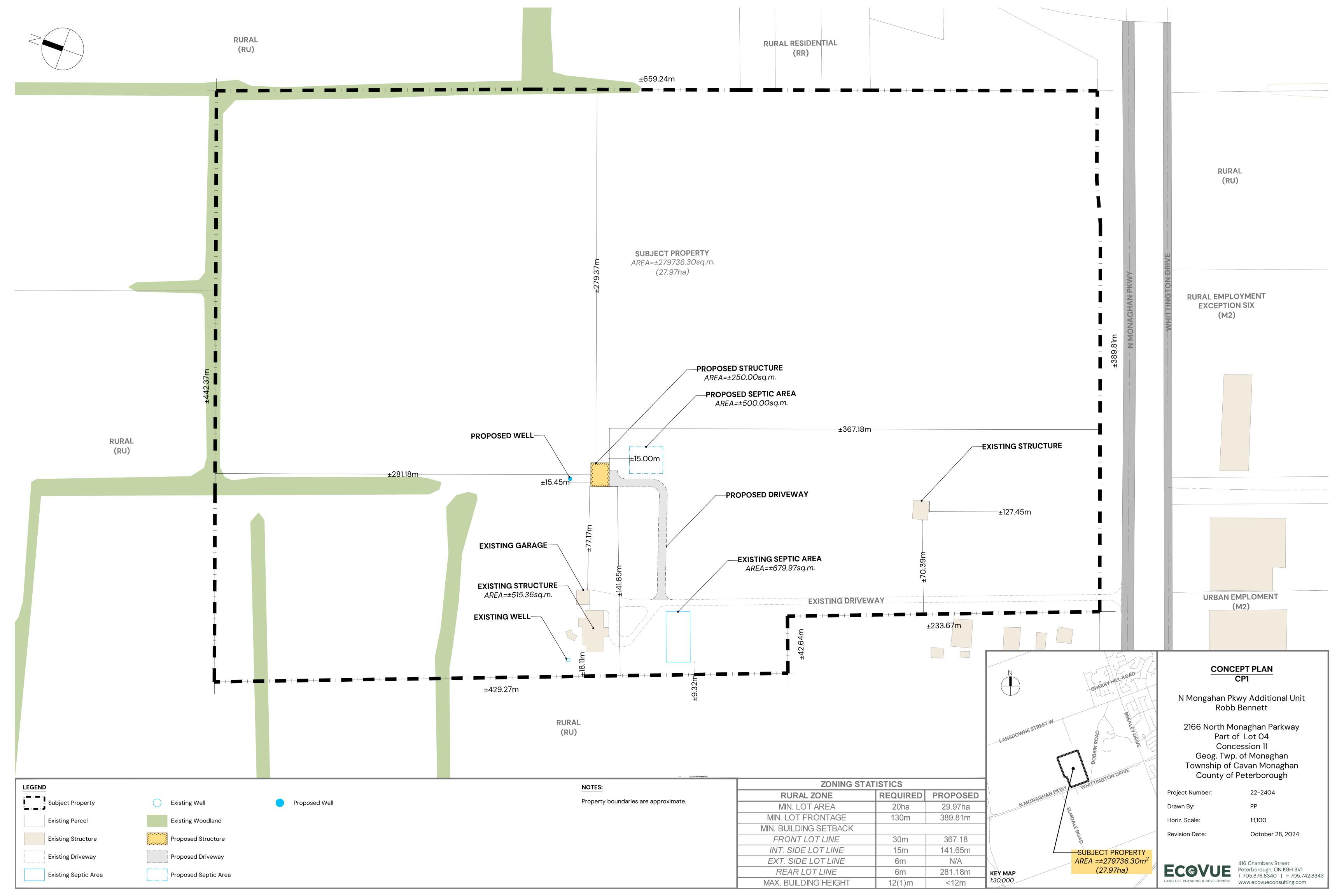
The MDS I Calculation was completed by EcoVue Consulting and concluded that the minimum required setback distance from the nearest neighbouring livestock facility is 162 metres. The proposed second dwelling is located approximately 273 metres from this facility. As such, the proposed dwelling complies with the necessary MDS I setback.

Additionally, the Township had requested that the property owner confirm the requirement for an Environmental Impact Study (EIS) with the Otonabee Region Conservation Authority (ORCA). As per correspondence received from Donald Allin (ORCA – Manager, Plan Review



and Permitting Services), and further correspondence received from the Township's Planning Department, an EIS was determined to not be required. A copy of this correspondence has been provided in **Appendix C** to this Report.







# 2.0 Policy Review

Land use policies and regulations at the provincial level that affect the subject lands include the *Planning Act* and the associated 2020 Provincial Policy Statement (PPS) and 2020 A Place to Grow: Growth Plan for the Greater Golden Horseshoe (Growth Plan). However, it should be noted that the Province of Ontario and Ministry of Municipal Affairs and Housing have recently approved the new Provincial Planning Statement (PPS), which is to come into effect on October 20, 2024, and is to replace the current 2020 PPS and Growth Plan. As such, only the policies of the new 2024 Provincial Planning Statement are being reviewed.

At the municipal level, the County of Peterborough Official Plan (CPOP), Township of Cavan Monaghan Official Plan (CMOP), and the Township of Cavan Monaghan Comprehensive Zoning By-law No. 2018-58 (CMZBL) are applicable.

In this section of the Report, the application is reviewed in the context of the policies and provisions contained within these documents.

#### 2.1 Provincial Planning Statement (2024)

The new 2024 Provincial Planning Statement (PPS) came into effect on October 20, 2024. This document replaces the 2020 Provincial Policy Statement and the 2020 A Place to Grow: Growth Plan for the Greater Golden Horseshoe.

This new document provides policy direction on matters of provincial interests as they are related to land use planning. The PPS is issued by the Province under Section 3 of the *Planning Act* and it is required that all decisions affecting planning matters "shall be consistent with" policy statements issued under the *Act*. Consideration has been given to the relevant provisions of the PPS with respect to the subject planning application.

### 2.1.1 BUILDING HOMES, SUSTAINING STRONG AND COMPETITIVE COMMUNITIES

Chapter 2 of the PPS contains policies designed to build strong and healthy communities in the Province of Ontario. According to Section 2.1.4 (Planning for People and Homes) of the PPS, municipalities are to:

"provide for an appropriate range and mix of housing options and densities required to meet projected requirements of current and future residents of the regional market area, planning authorities shall:



- a) maintain at all times the ability to accommodate residential growth for a minimum of 15 years through lands which are designated and available for residential development; and
- b) maintain at all times where new development is to occur, land with servicing capacity sufficient to provide at least a three-year supply of residential units available through lands suitably zoned, including units in draft approved or registered plans."

Furthermore, Section 2.1.6 a) states that: "[p]lanning authorities should support the achievement of complete communities by: a) accommodating an appropriate range and mix of land uses, housing options, [...]". The PPS defines the term "housing options" as follows:

**"Housing options:** means a range of housing types such as, but not limited to singledetached, semidetached, rowhouses, townhouses, stacked townhouses, multiplexes, additional residential units, tiny homes, laneway housing, garden suites, rooming houses and multi-residential buildings, including low-and mid-rise apartments [...]"

The proposed development is located within the rural area of the Township of Cavan Monaghan; according to the applicable PPS and Official Plan policies (discussed in greater detail later in this Section and Report), limited, compatible residential development is permitted within the rural area of the Township. It is our opinion that, although development is typically directed to the settlement areas, the entirety of single-detached dwelling development cannot be located exclusively within the Township's settlement areas. As such, a portion of this development is required to occur within the rural areas.

Furthermore, it is our opinion that the construction of a second detached residential dwelling on a 27-hectare lot, which will be serviced via private individual well and septic and will be setback a minimum of 370 metres from North Monaghan Road, can be considered limited, compatible development. The balance of the lands (~20 hectares) will continue to be used for agricultural purposes, and no removal of vegetation is required to accommodate the proposed dwelling.

#### 2.1.2 RURAL AREAS IN MUNICIPALITIES

It is stated in Section 2.5.1(a) that "[h]ealthy, integrated and viable rural areas should be supported by...building upon rural character and leveraging rural amenities and assets". The subject lands currently contain an existing residential dwelling. The proposed amendment



will permit the constructing of a second detached residential dwelling on private individual well and septic that will maintain the existing rural character of the area.

#### 2.1.3 RURAL LANDS IN MUNICIPALITIES

Section 2.6 of the PPS speaks to rural lands in municipalities. It is stated in Section 2.6.1 that permitted uses within rural lands shall include:

- a) The management or use of resources;
- Resource-based recreational uses (including recreational dwellings not intended as permanent residences);
- c) Residential development, including lot creation, where site conditions are suitable for the provision of appropriate sewage and water services;
- d) Agricultural uses, agriculture-related uses, on-farm diversified uses and normal farm practices, in accordance with provincial standards;
- e) Home occupations and home industries;
- f) Cemeteries; and,
- g) Other rural land uses.

As per the above-noted policy, residential development is permitted within the rural areas where individual private servicing can be provided. As noted, the second dwelling can be accommodated on the subject property on private services without negative impacts. Therefore, it is our opinion that the proposed OPA is consistent with Section 2.6.1 of the PPS.

Section 2.6.2 of the PPS states that "development that can be sustained by rural service levels should be promoted", and Section 2.6.3 states that "development shall be appropriate to the infrastructure which is planned or available and avoid the need for the uneconomical expansion of this infrastructure".

The future detached residential dwelling is proposed to be serviced via private individual well and septic system. As the existing residential dwelling on the subject lands is currently connected to private individual well and septic, there is no concern relating to establishing servicing for the future detached residential dwelling. Furthermore, the proposed



development will not impact any current agricultural uses and does not require an uneconomical expansion of infrastructure as private services will be utilized.

Therefore, it is our opinion that the proposed OPA on the subject lands is consistent with Section 2.5 and 2.6 of the PPS.

#### 2.1.4 SEWAGE, WATER AND STORMWATER POLICIES

Policies related to Sewage, Water and Stormwater are found in Section 3.6 of the PPS. Section 3.6.4 states that:

"Where municipal sewage services and municipal water services or private communal sewage services and private communal water services are not available, planned or feasible, individual onsite sewage services and individual on-site water services may be used provided that site conditions are suitable for the long-term provision of such services with no negative impacts [...]"

As stated, the future detached residential dwelling will be serviced via private individual well and septic. Based on the size of the property and proximity to adjacent dwellings, it is anticipated that a future septic system will have no negative impacts. The existing residential dwelling will continue to be serviced via existing individual private individual well and septic, and there is no anticipated increase in usage or consumption to the existing system.

#### 2.1.5 NATURAL HERITAGE

Chapter 4 of the PPS outlines policies regarding the wise use and management of resources. Specifically, Section 4.1 speaks to natural heritage. The applicable Subsections under Section 4.1 are listed below:

"4.1.1 Natural features and areas shall be protected for the long term.

[...]

4.1.5 Development and site alteration shall not be permitted in: [...] d) significant wildlife habitat; [...] unless it has been demonstrated that there will be no negative impacts on the natural features or their ecological functions.



- 4.1.6 Development and site alteration shall not be permitted in fish habitat except in accordance with provincial and federal requirements.
- 4.1.7 Development and site alteration shall not be permitted in habitat of endangered species and threatened species, except in accordance with provincial and federal requirements.
- 4.1.8 Development and site alteration shall not be permitted on adjacent lands to the natural heritage features and areas identified in policies 4.1.4, 4.1.5, and 4.1.6 unless the ecological function of the adjacent lands has been evaluated and it has been demonstrated that there will be no negative impacts on the natural features or on their ecological functions."

According to the available Provincial aerial mapping and the County of Peterborough GIS, there appears to be signs of trenching and/or an intermittent stream through the southern portion of the subject lands, within 120 metres of the proposed second dwelling location. The balance of the lands do not contain any natural heritage or hydrologic features.

Based on the identification of the watercourse on the subject lands, County of Peterborough and Township of Cavan Monaghan staff requested that the property owner correspond with the Otonabee Region Conservation Authority (ORCA) to determine the hydrologic importance to the feature, if any.

Correspondences received from ORCA on August 23, 2024, stated the following:

"We have completed a historical analysis of this drainage area. Trenching was carried out sometime between 2002 and 2013 to accommodate agricultural practices and tile drainage of the fields and surrounding area. Prior to this modification, no watercourse, containing a bed, banks or sides existed in the area. The area is not hydrologically connected to a natural watercourse, nor drains any upstream hydrologic features. As the feature is purely anthropogenic in nature and not regulated as a watercourse by the Authority, it would not qualify as a Key Hydrologic Feature."

Based on the above assessment from ORCA, and further correspondence from Township Planning staff stating that additional technical works related to natural heritage would not be



required, it is our opinion that the proposed development will have no negative impact on natural heritage or hydrologic features.

Therefore, it is our opinion that the proposed Official Plan and Zoning By-law Amendments are consistent with Section 4.1 of the PPS.

#### 2.1.6 NATURAL HAZARDS AND HUMAN MADE HAZARDS

Chapter 5 of the PPS address developments that occur within natural and human-made hazards. Section 5.2.2 states that "[d]evelopment shall generally be directed to areas outside of:

- a) hazardous lands adjacent to the shorelines of the Great Lakes -St. Lawrence River System and large inland lakes which are impacted by flooding hazards, erosion hazards and/or dynamic beach hazards;
- b) hazardous lands adjacent to river, stream and small inland lake systems which are impacted by flooding hazards and/or erosion hazards; and
- c) c) hazardous sites."

The lands proposed to be developed as a result of this amendment do not contain any natural or human-made hazards such as steep slopes or floodplains.

As such, it is our opinion that the proposal is consistent with Chapter 5 of the PPS.



#### 2.2 Local Planning Documents

In addition to demonstrating consistency with Provincial planning policies, it is necessary that the proposal conforms to the policies and provisions of the municipal planning documents. The County of Peterborough Official Plan and the Township of Cavan Monaghan Comprehensive Zoning By-law No. 2018-58 are reviewed in the sections below.

#### 2.2.1 COUNTY OF PETERBOROUGH OFFICIAL PLAN

The County of Peterborough Official Plan (CPOP) is a high-level document intended to direct all forms of development to appropriate lands within the County, while protecting important natural features, such as lakes, rivers, woodlands, and species habitat. Applicable policies within the CPOP are addressed below.

The subject lands are designated <u>Rural and Cultural Landscape</u> according to Section 4.3 to the County of Peterborough Official Plan (CPOP).

As stated in Section 4.2.2 of the CPOP, some of the objectives of the <u>Rural and Cultural Landscape</u> include:

"to permit an amount and type of development in the rural area consistent with maintaining its rural and cultural landscape; [...] and

to provide for limited rural development and to ensure that such development does not threaten the quality or quantity of ground and surface water; [...]"

It is our opinion that the proposed Official Plan Amendment (OPA) to permit a second permanent detached residential dwelling, which will be supported via private individual well and septic, within the rural area of the Township, aligns with the County's goals for the <u>Rural and Cultural Landscape</u> areas.

The General Development policies for the Rural and Cultural Landscape (Section 4.3.3.1) state that:

"Rural areas will generally be the focus of resource activity, resource based recreational activity and **other rural land uses**. The County, recognizing the need for growth on a limited basis, **will permit non-agricultural related uses in the rural** 



community <u>outside prime agricultural areas</u> and other agricultural areas designated in local plans in accordance with Section 4.3.3.2 which reflect the cultural and rural character of the area, promote a variety of living and employment opportunities for the rural community and do not negatively impact on the natural environment that cannot be located in settlement areas; [...]

Furthermore, this Section states that new land uses, including the creation of lots, shall comply with Minimum Distance Separation (MDS I) formulae, and with the Source Water Protection policies of Section 5.7 (if applicable). As summarized in Section 1.3 of this Report, the proposed dwelling location complies with the required MDS I setbacks.

Section 4.3.3.2 of the CPOP states that "[I]ocal plans, except those of the Townships of Trent Lakes and North Kawartha, will designate on map schedules prime agricultural areas". This Section proceeds to provide policies for prime agricultural areas, including what is permitted in these areas and how municipalities will evaluate proposed development within these areas.

Although the Township of Cavan Monaghan Official Plan contains a Prime Agricultural designation, the subject lands are not located within this designation.

Therefore, the addition of an additional residential unit on the subject lands conforms to Section 4.3.3.1 of the CPOP. Each detached residential dwelling will be privately serviced, will not impact natural heritage features, and will continue to maintain the existing agricultural use occurring on the balance of the lands (i.e. ~20 hectares).

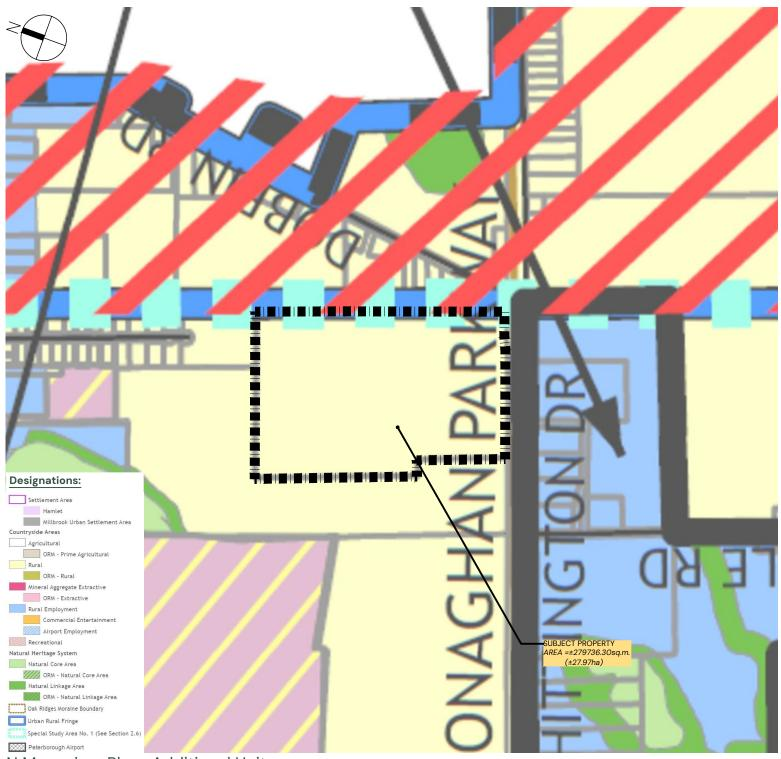
Based on the above, it is our opinion that the proposed Official Plan and Zoning By-law Amendments to permit a second detached residential dwelling on the subject lands conforms to the policies of the CPOP.

#### 2.2.2 TOWNSHIP OF CAVAN MONAGHAN OFFICIAL PLAN

According to Schedule 'A' of the Township of Cavan Monaghan Official Plan (CMOP), the subject lands are designated within the <u>Rural Areas</u>. Policies applicable to the <u>Rural Areas</u> are contained in Section 5.2 of the CMOP.



#### Figure 3 - Township of Cavan Monaghan Official Plan Schedule 'A' Land Use



#### N Mongahan Pkwy Additional Unit Robb Bennett

2166 North Monaghan Parkway Part of Lot 04 Concession 11 Geog. Twp. of Monaghan Township of Cavan Monaghan County of Peterborough

Project Number:

22-2404

Horiz. Scale:

1:1,000

Date:

October 28, 2024

416 Chambers Street Peterborough, ON K9H 3VI T 705.876.8340 | F 705.742.8343 www.ecovueconsulting.com

#### 2.2.2.1 RURAL AREAS DESIGNATION

Section 5.2.1 states that the goal of the Rural Areas designation to:

- "a) Protect land suitable for agricultural production from scattered development and land uses which are unrelated to agriculture;
- b) Direct limited non-farm growth to the Rural designation provided it will not interfere with or limit surrounding farm activity; and,
- c) Encourage rural economic activity [...]"

Section 5.2.2 proceeds to detail the permitted uses within the Rural Areas, which includes

"[l]imited residential uses, recreational uses and small-scale commercial or industrial uses such as the following are also permitted:

a) Single dwelling houses on existing lots of record or lots created by a consent to a land severance are permitted provided they are compatible with adjacent land uses; [...]"

The proposed Official Plan Amendment is being submitted in order to seek relief from Section 5.2.2a) of the CMOP. As stated in the above policy, only single dwelling houses are permitted on existing lots of record, where compatible; there is no consideration for additional detached residential dwellings.

The proposed OPA would place subject lands into a <u>Special Policy in Rural Area</u> designation, limiting subject lands to two (2) detached residential dwellings. A summary of the requested OPA is summarized in the following Subsection of this Report.

It is our opinion that the Official Plan Amendment to permit a second dwelling on the subject lands is in keeping with the spirit and intent of the CMOP.

The policies of Section 5.2.1 permit compatible, non-agricultural development, and encourage non-farm growth within the Rural area, provided it does not interfere with neighbouring agricultural activity. It is our opinion that the addition of a second detached residential dwelling on a large rural parcel of land (~27 hectares) will not interfere with the existing agricultural use occurring on the balance of the lands, nor surrounding agricultural uses, and complies with applicable MDS I setbacks, all of which meets the Township's goals for the Rural Areas.



### 2.2.3 TOWNSHIP OF CAVAN MONAGHAN COMPREHENSIVE ZONING BY-LAW NO. 2018-58

According to Schedule B-5 of the Township of Cavan Monaghan Comprehensive Zoning Bylaw No. 2018-58 (CMZBL), the property is entirely zoned Rural (RU) (Figure 4).

According to Section 7.2, the RU Zone permits a maximum of one (1) accessory apartment and/or single detached dwelling. The RU Zone therefore does not currently permit the construction of a second detached residential dwelling; as such, an amendment is required in order to permit the proposed development.

Table 1 below shows the provisions of the RU Zone as they compare to the subject lands before and after the proposed development of a second detached residential dwelling.

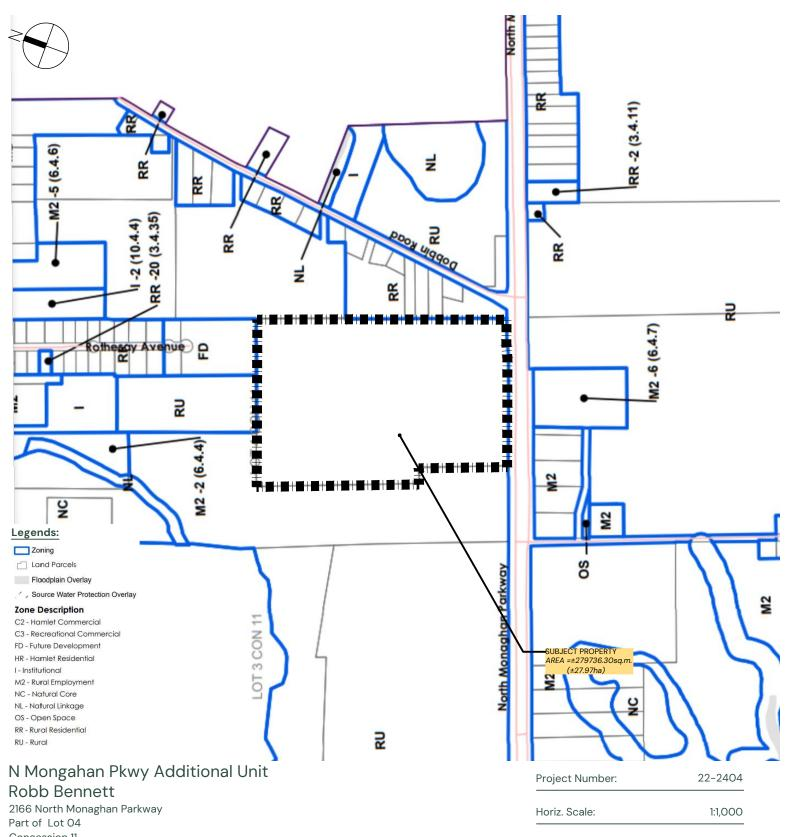
	Rural (RU) Zone Requirement	Existing	Proposed
Minimum Lot Area	20.0 hectares	27.81 hectares	Unchanged
Minimum Lot Frontage	130.0 metres	~385 metres on North Monaghan Parkway	Unchanged
Minimum Front Yard	30.0 metres	~ 370.0 metres	> 370.0 metres
Minimum Interior Side Yard	5.0 metres	18.11 metres	141.65 metres
Minimum Side Yard if adjacent to any Residential Zone boundary	15.0 metres	> 279.37 metres	279.37 metres
Minimum Exterior Side Yard	6.0 metres	N/A	N/A
Minimum Rear Yard	6.0 metres	~ 280 metres	281.18 metres
Minimum Rear Yard if adjacent to any Residential Zone boundary	15.0 metres	~ 280 metres	281.18 metres
Maximum Building Height (of dwellings)	12.0 metres	12.0 metres	12.0 metres



As seen in the above Table, the subject lands will continue to exceed the lot regulations of the RU Zone. Notwithstanding, a Zoning By-law Amendment (ZBA) is required in order to permit the construction of the second detached residential dwelling. The proposed ZBA would rezone the subject lands to a site-specific Rural Exception-XX (RU-XX) Zone, which would allow a second permanent residential dwelling on the property.



#### Figure 4 - Township of Cavan Monaghan Zoning Bylaw Schedule A Map B-5



Concession 11

Geog. Twp. of Monaghan Township of Cavan Monaghan County of Peterborough

Date:

October 28, 2024

416 Chambers Street Peterborough, ON K9H 3V1 T 705.876.8340 | F 705.742.8343 www.ecovueconsulting.com



This planning report describes the proposed Official Plan and Zoning By-law Amendment applications in order to permit the construction of a second detached residential dwelling on the subject lands and provides analysis for the application in the context of the Provincial Planning Statement, the County of Peterborough Official Plan, the Township of Cavan Monaghan Official Plan, and the Township of Cavan Monaghan Comprehensive Zoning By-law No. 2018–58.

It is the opinion of the author that:

- The proposed development is consistent with the applicable provisions of the 2024
   Provincial Planning Statement;
- The proposed development conforms to the purpose and intent of the County of Peterborough Official Plan and Township of Cavan Monaghan Official Plan;
- An amendment to the Township's Zoning By-law is required to permit the site-specific features of the development;
- The proposed development represents good planning and is in the public interest.
- The applications for Official Plan Amendment and Zoning By-law Amendment to permit the second detached residential dwelling on the subject lands should be approved.

Respectfully submitted,

ECOVUE CONSULTING SERVICES INC.

J. Kent Randall B.E.S., MCIP, RPP

ssica Rae Reid

**Principal Planner** 

Jessica Rae Reid, B.A

Planner







# Appendices

#### 4.1 Appendix A:

Pre-Consultation Summary: County of Peterborough and Township of Cavan Monaghan



From: To:

**Subject:** FW: OPA + ZBA (2166 North Monaghan Parkway)

**Date:** August 26, 2024 11:48:03 AM

From:

Sent: Saturday, August 17, 2024 9:57 AM

To:

**Subject:** FW: OPA + ZBA (2166 North Monaghan Parkway)

Morning Ashlyn, as discussed see the attached email. I can ask a fellow I know at ORCA if the EIS is in fact needed since the trench/water course was man made {if you want me too} I'll get the approx. barn size for you also & there are 8 stalls in it.

Talk soon.

RB

**From:** Jessica Auchterlonie **Sent:** August-16-24 4:06 PM

To: Robb Bennett

Cc: Karen Ellis ; Matthew Wilkinson

**Subject:** OPA + ZBA (2166 North Monaghan Parkway)

Good morning Robb,

Following our meeting on Wednesday 14<sup>th</sup> August, 2024 at the Township Office please see the relevant information below relating to the proposed second single detached dwelling on the property located at 2166 North Monaghan Parkway.

Official Plan Amendment Application (OPA)
Zoning By-law Amendment Application (ZBA)

The OPA fee is \$3000.00 and the ZBA fee is \$1700. You will need to confirm the ORCA Planning Act Application review fees: ORCA Planning Fees

In addition to the OPA and ZBA, a scoped Environmental Impact Study (EIS) will be required as the proposed location of the single detached dwelling is within 120 metres of a natural feature. You may wish to consult with ORCA on an appropriate scope for the EIS.

For the justification of the Planning Act Applications you may wish to consider the following sections of the <u>Township's Official Plan</u>:

Section 2.2.2 (Agriculture)

Section 5.1.4 – General Development Policies in the Agricultural Designation (these policies do not apply but may provide some direction to help justify the proposal)

Section 5.2 – Rural Areas

5.2.1 b)

8.2 – Amendments to the Plan

And the following sections of <u>By-law No. 2018-58</u>, <u>as amended</u>: Section 7- Agricultural and Rural Zones Section 8.4 – Complete Application Section 11.2 Section 11.3

Please also have an MDS I Calculation completed and provide the following information regarding the barn located at 2236 North Monaghan Parkway: MDS I — Data Sheet (Please note this is a Township of Wellesley Form – we are borrowing it until I have time to create one for the Township of Cavan Monahgan).

Please also include the side of the barn and the number of livestock that can be kept in it.

If you have any further questions please let me know.

Thanks for your time, Jess

Jessica Auchterlonie Planning, Building and By-Law Administrator

Phone: 705-932-9347 Fax: 705-932-3458

Email: <u>iauchterlonie@cavanmonaghan.net</u>



We are currently experiencing an extremely high volume of land use inquiries. If you have submitted a land use inquiry you should receive a confirmation email and then you will be placed in the land use inquiry queue.

If you have an inquiry about a property in the Township of Cavan Monaghan please submit a land use inquiry for by visiting our website. <u>Land Use Inquiry Form - Township of Cavan Monaghan</u>

Please note we continue to respond to inquires about planning application notices as quickly as possible.

This email message and any files transmitted with it are proprietary and confidential information of the sender and are intended only for the person(s) to whom this email is addressed. If you have received this email message in error,

please notify the sender immediately by telephone or email and destroy the original message without making a copy.	
Virus-free. <u>www.avg.com</u>	

#### 4.2 Appendix B:

Minimum Distance Separation I Calculations: EcoVue Consulting Services Inc.





#### MDSI

#### General information

Application date Sep 16, 2024 Municipal file number

Proposed application

Building permit for the construction of a dwelling

(farm or non-farm)

Applicant contact information Robb Bennett 2166 North Monaghan Parkway Township of Cavan-Monaghan, ON rbennett@liftlock.ca Location of subject lands County of Peterborough Township of Cavan Monaghan MONAGHAN Concession 11, Lot 4 Roll number: 1509

#### Calculations

#### 2166 N. Monaghan Pkwy Add'l Un

Farm contact information Robb Bennett 2166 North Monaghan Parkway Township of Cavan-Monaghan, ON 705-749-3488 rbennett@liftlock.ca Location of existing livestock facility or anaerobic Total lot size digestor 27.97 ha

County of Peterborough Township of Cavan Monaghan MONAGHAN Concession 11, Lot 4 Roll number: 1509

#### Livestock/manure summary

Manure Form	Type of livestock/manure	Existing maximum number	Existing maximum number (NU)	Estimated livestock barn area
Solid	Horses, Medium-framed, mature; 227 - 680 kg (including unweaned offspring)	27	27 NU	627 m²

#### Setback summary

Existing manure storage

No storage required (manure is stored for less than 14 days)

Design capacity

27 NU

Potential design capacity

81 NU

Factor A (odour potential) Factor D (manure type) 0.7

0.7

Factor B (design capacity)

298.77

Factor E (encroaching land use)

1.1

Building base distance 'F' (A x B x D x E) (minimum distance from livestock barn)

Actual distance from livestock barn

162 m (531 ft)

NA

Storage base distance 'S' (minimum distance from manure storage)

Actual distance from manure storage

No existing manure storage

NA

#### Preparer signoff & disclaimer

Preparer contact information

Roy Haig EcoVue Consulting Services Inc. 51 Piatt Rd Warkworth, ON K0K 3K0 705-875-7199 rhaig63@gmail.com

Signature of preparer

Roy Haig , Sr. Eng. Tech

SEP 16,2024 Date (mmm-dd-yyyy)

#### Note to the user

The Ontario Ministry of Agriculture, Food and Rural Affairs (OMAFRA) has developed this software program for distribution and use with the Minimum Distance Separation (MDS) Formulae as a public service to assist farmers, consultants, and the general public. This version of the software distributed by OMAFRA will be considered to be the official version for purposes of calculating MDS. OMAFRA is not responsible for errors due to inaccurate or incorrect data or information; mistakes in calculation; errors arising out of modification of the software, or errors arising out of incorrect inputting of data. All data and calculations should be verified before acting on them.

© King's Printer for Ontario, 2012-24

#### 4.3 Appendix C:

Correspondence with Otonabee Region Conservation Authority and Township of Cavan Monaghan



Matthew Wilkinson Jessica Rae Reid; Karen Ellis; Jessica Auchterlonie

Ashlyn Kennedy

RE: Bennett - 2166 North Monaghan Parkway - Drainage Trench

September 4, 2024 3:03:56 PM

Hi Jessica,

I hope you're doing well.

Yes, based on the email provided by ORCA we wouldn't require any additional environmental studies, at this time. Please speak to it in the justification report.

Sincerely.



Matt Wilkinson 988 County Road 10 Millbrook ON LOA 1G0 www.cavanmonaghan.net Planner Direct: 705-932-9321

Fax: 705-932-3458 Email: mwilkinson@cavanmonaghan.net

Legitimate emails from Matt Wilkinson will always come from mwilkinson@cavanmonaghan.net. Always verify the sender's email address and be cautious of phishing scams. Any agreement to change a wire or Electronic Funds Transfer (EFT) request must be confirmed in writing with the Finance Department. To cancel, change or update your account information please email your request to payables@cavanmonaghan.net

This email message and any files transmitted with it are proprietary and confidential information of the sender and are intended only for the person(s) to whom this email is addressed. If you have received this email message in error, please notify the sender immediately by telephone or email and destroy the original message without making a copy.

From: Jessica Rae Reid < jreid@ecovueconsulting.com>

Sent: September 3, 2024 11:02 AM

 $\textbf{To:} \ Karen \ Ellis < kellis @ cavanmonaghan.net>; \ Matthew \ Wilkinson < mwilkinson @ cavanmonaghan.net>; \ Lessica \ Auchterlonie < jauchterlonie @ cavanmonaghan.net>; \ Matthew \ Wilkinson < mwilkinson <$ 

Cc: Ashlyn Kennedy <akennedy@ecovueconsulting.com>

Subject: Bennett - 2166 North Monaghan Parkway - Drainage Trench

 $Some people who received this message don't often get email from \underline{ireid@ecovueconsulting.com}. \underline{Learn \ why \ this \ is \ important}$ 

Good morning, Karen, Matt, and Jessica,

I hope you are all keeping well and had a lovely long weekend.

I am assisting Ashlyn on this file while she is away, and I had a quick question about the email below. Can I just confirm that, if we were to submit the required applications prior to the new PPS coming into place, no environmental works will be required related to the historical trenching on-site, based on the email below from Don @ ORCA?

Happy to chat any time.

Kind regards, Jess

Jessica Rae Reid, BA (she/her)



EcoVue Consulting Services Inc.

416 Chambers Street Peterborough, Ontario K9H 3V1 705.876.8340 office 705.482.9812 direct 705.742.8343 fax 877.652.1466 toll free www.ecovueconsulting.com

From: Donald Allin [mailto:dallin@otonabeeconservation.com]

Sent: August-23-24 4:04 PM

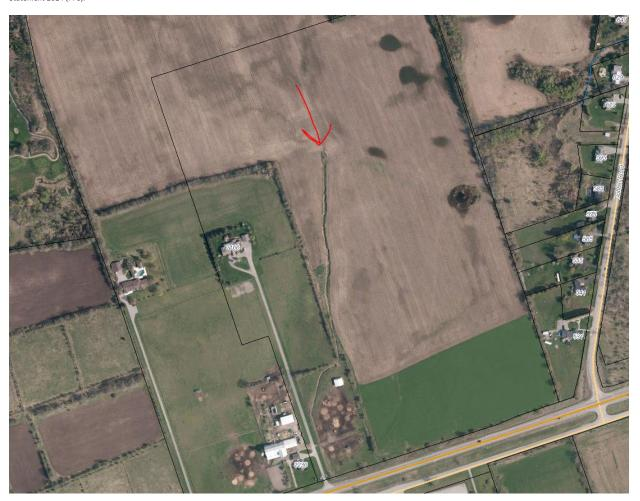
To: Robb Bennett < rbennett@liftlock.ca>

Cc: Karen Ellis <a href="mailto:kellis@cavanmonaghan.net">kellis@cavanmonaghan.net</a>; <a href="mailto:mwilkinson@cavanmonaghan.net">mwilkinson@cavanmonaghan.net</a>; <a href="mailto:kellis@cavanmonaghan.net">kellis@cavanmonaghan.net</a>; <a href="mailto:kellis@cavanmonaghan.net">kellis@cavanmonaghan.net</a>> <a href="mailto:kellis@cavanmonaghan.net">kellis@cavanmonaghan.net</a>> <a href="mailto:kellis@cavanmonaghan.net">kellis@cavanmonaghan.net</a> <a href="mailto:kellis@cavanmonaghan.net">mailto:kellis@cavanmonaghan.net</a> <a href="mailto:kellis@cavanmonaghan.net">kellis@cavanmonaghan.net</a> <a href="mailto:kellis@cavanmonaghan.net">kellis@cavanmonaghan.net</a> <a href="mailto:kellis@cavanmonaghan.net">kellis@cavanmonaghan.net</a> <a href="mailto:kellis@cavanmonaghan.net">kellis@cavanmonaghan.net</a> <a href="mailto:

Subject: RE: Bennett - 2166 North Monaghan Parkway - Drainage Trench

We have completed a historical analysis of this drainage area. Trenching was carried out sometime between 2002 and 2013 to accommodate agricultural practices and tile drainage of the fields and surrounding area. Prior to this modification, no watercourse, containing a bed, banks or sides existed in the area. The area is not hydrologically connected to a natural watercourse, nor drains any upstream hydrologic features. As the feature is purely anthropogenic in nature and not regulated as a watercourse by the Authority, it would not qualify as a Key Hydrologic Feature.

Please note that studies required by the Growth Plan will no longer be required after October 20<sup>th</sup> when that guidance document is revoked and replaced by the Provincial Planning Statement 2024 (PPS).



Don Allin Manager, Plan Review & Permitting Services Otonabee Region Conservation Authority 250 Milroy Drive, Peterborough, ON, K9H 7M9 705-745-5791 x225

 $\underline{dallin@otonabeeconservation.com}$ 

Virus-free.www.avg.com



Peterborough, Ontario
K9H 3V1
PHONE // 705.876.8340
TOLL FREE // 877.652.1466
FAX // 705.742.8343
EMAIL // info@ecovueconsulting.com
WEB // www.ecovueconsulting.com

416 Chambers Street